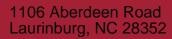
## **Northside Square Shopping Center**







### THE SPACE

1106 Aberdeen Road, Laurinburg, NC, 28352 Location COUNTY Scotland

## **HIGHLIGHTS**

- 1,200 SF- 6,730 SF available for lease
- Anchored by Food Lion and Family Dollar
- Professionally managed and well maintained
- Close proximity to the Central Business District
- Pylon signage available
- Plenty of parking
- Great visibility
- Zoning is GB



Suite	Tenant	Square Feet	Lease Type	Notes
1106A	Vacant	1,200	\$1.63 S/F NNN	Call broker for rates
1110	Vacant	6.730	\$1.63 S/F NNN	Call broker for rates . TIA negotiable

### **POPULATION**

1.00 MILE	3.00 MILE	5.00 MILE
2,053	10,666	17,227

### **AVERAGE HOUSEHOLD INCOME**

1.00 MILE	3.00 MILE	5.00 MILE
\$45,801	\$50,462	\$59,123

### NUMBER OF HOUSEHOLDS

1.00 MILE	3.00 MILE	5.00 MILE
834	4,514	7,080

PROPERTY FEATURES	
TOTAL TENANTS	6
BUILDING SF	43,320
LAND SF	278,784
LAND ACRES	6.40
YEAR BUILT	1988
BUILDING CLASS	С
TOPOGRAPHY	Flat
NUMBER OF STORIES	1
NUMBER OF BUILDINGS	1

### TENANT INFORMATION

MAJOR TENANT/S	Food Lion and Family Dollar
LEASE TYPE	NNN





About Laurinburg, NC

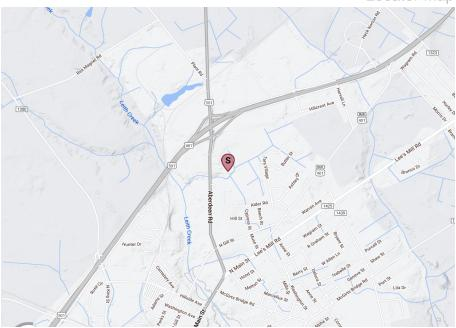
Locator Map

 Laurinburg is situated in the southeastern part of North Carolina, approximately 70 miles southwest of the state capital, Raleigh, and about 40 miles northwest of the city of Fayetteville. It is in close proximity to the South Carolina border.

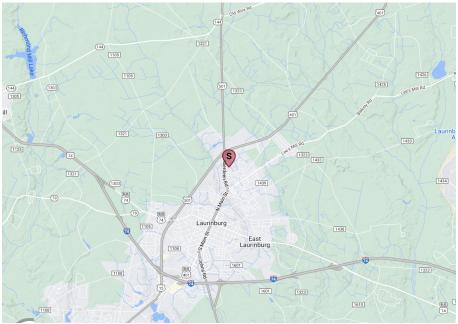
Laurinburg was founded in the late 18th century and has a rich history, including its involvement in the American Revolutionary War. The city was named after a plantation owned by Major General Matthew Laurin, a prominent landowner in the area.

Historically, Laurinburg's economy has been closely tied to agriculture, particularly tobacco farming. However, like many other communities in the region, its economy has diversified over the years. Today, Laurinburg has a mix of industries, including manufacturing, healthcare, education, and retail.

Laurinburg's friendly community offers fishing, boating and hiking. The beautiful landscapes create a quaint southern town that is enjoyed by many.

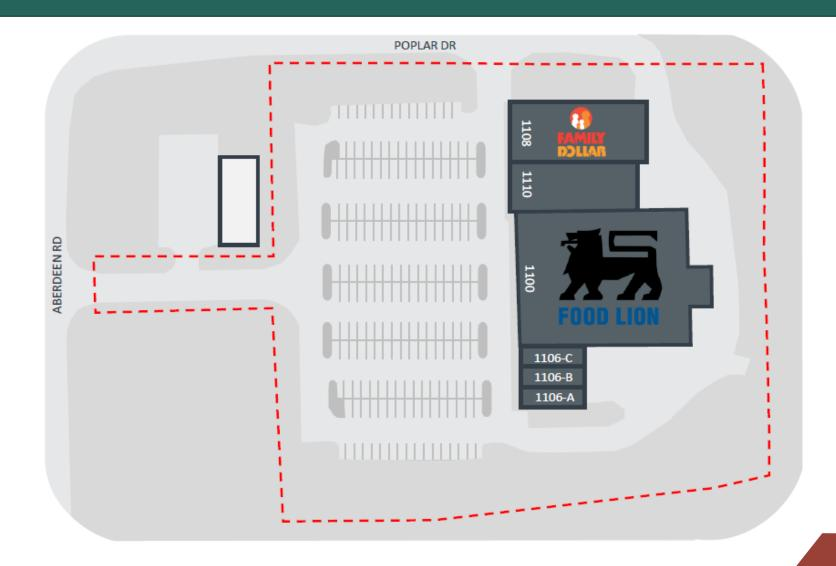


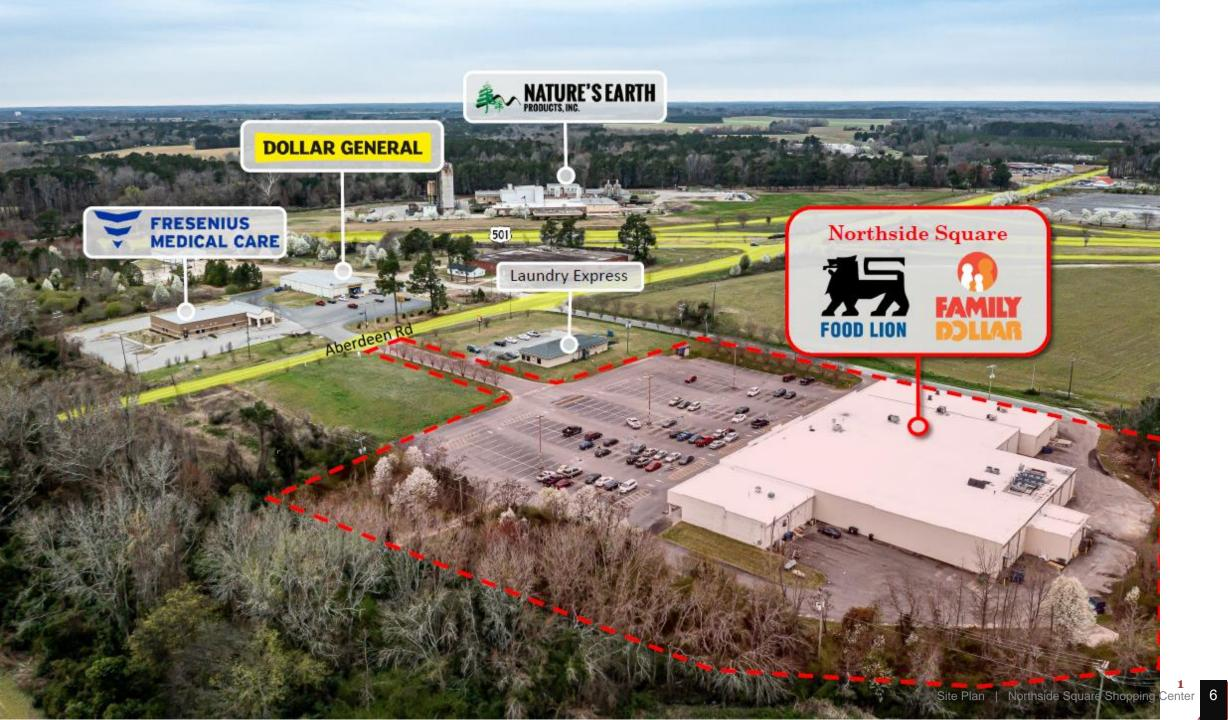
Regional Map



# Site Plan

Unit Tenant		Sq Ft
1108	Family Dollar	8,000
1110 Available		6,730
1100 Food Lion		25,000
1106-C Magic Nails		1,200
1106-B Restaurant		1,200
1106-A	Available	1,200







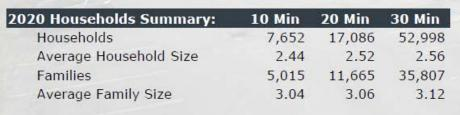
	20	)20 Households	
60,000			
50,000			
40,000			
30,000			
20,000			a de la constantina della cons
10,000	A CONTRACT OF STREET		
0			
	10 Min	20 Min	30 Min
		A O	



2020 Population Summary:	10 Min	20 Min	30 Min
Population	19,711	45,603	143,261
Daytime Population	22,308	44,423	136,730
Workers	9,069	14,843	45,316
Residents	13,239	29,580	91,414

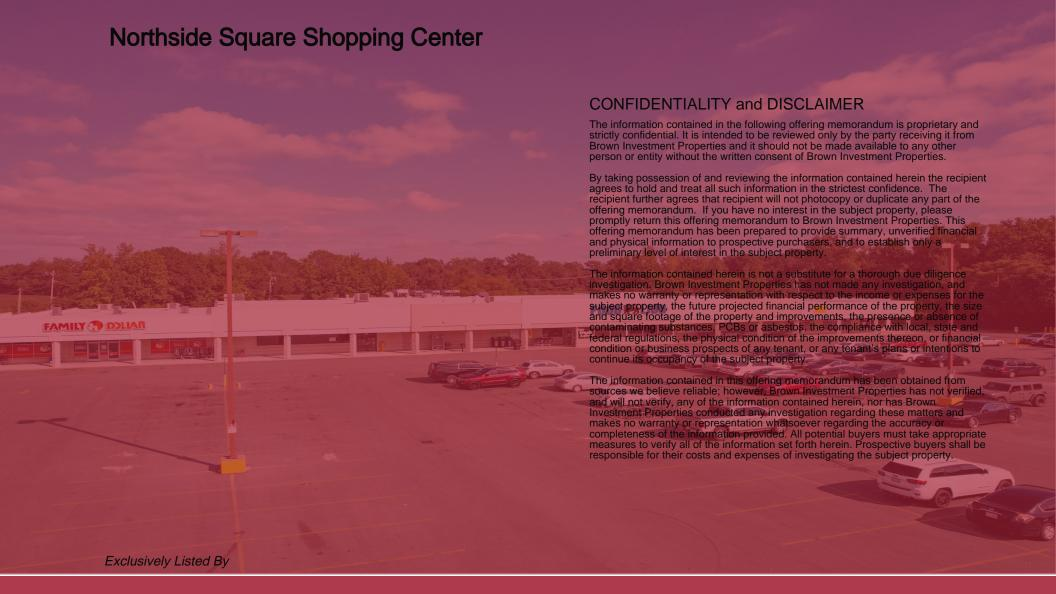
2020 Household Income	10 Min	20 Min	30 Min
Avg Household Income	\$43,787	\$45,814	\$47,719
Median Household Income	\$30,476	\$33,126	\$34,785







2020 Households by Household Income:	10 Min	20 Min	30 Min
<\$15,000	2,062	4,129	11,806
\$15,000 - \$24,999	1,260	2,725	8,232
\$25,000 - \$34,999	821	1,984	6,568
\$35,000 - \$49,999	1,031	2,404	7,726
\$50,000 - \$74,999	1,180	2,730	8,869
\$75,000 - \$99,999	592	1,445	4,809
\$100,000 - \$149,999	590	1,305	3,601
\$150,000 - \$ 199,999	69	269	849
\$200,000+	47	93	537





Cynthia Rosasco Broker (336) 954-7582

